

## **Twin River Outfitters** on the JAMES RIVER



# FIFTY MILER AWARD- QUALIFYING **CANOE CAMPING TREK**

## **5 DAY / 4 NIGHT RIVER EXPEDITION**

- \* 50 MILER QUALIFYING Truly one of the best river trips in the Mid Atlantic to obtain this award.
- \* SO MANY RAPIDS Trip includes over 120 rapids to keep it fun, but still suitable for canoe camping.
- \* EXTRAORDINARILY SCENIC Stunning Blue Ridge Mountain views the entire length of the trip.
- \* A TRUE WILDERNESS EXPERIENCE Compared to other more developed rivers.
- \* NO CANOE PORTAGES REQUIRED Paddle 63 miles without stopping.
- \* UPPER JAMES RIVER WATER TRAIL So cool it was made a Scenic Blueway Trail.
- \* KAYAK THE JAMES RIVER GORGE Mix up the fun and kayak the last day.
- \* VIRGINIA SCENIC RIVER STATUS Entire river section designated scenic by State of Virginia









Paddle 63 miles of the historic upper James River in Virginia from the headwaters at Iron Gate to the Snowden Dam. Experience over 100 class I rapids, and 20 challenging class II rapids, and the infamous Balcony Falls (Class III) rapid that can be paddled around. Bring your fishing pole and try your hand at fishing along the way. Camp nightly at wilderness river side campsites locations along the way. Optional river clean up service project can be added and this trek meets the "50 MILER" award requirements.

5-Day trips start on Sunday or Monday



















## 5-Day/4-Night Schedule Iron Gate to Snowden

DAY 1	<ul> <li>Orientation Times of 8:30am or 11am. (this will be selected at time of reservation)</li> <li>Plan to arrive prior to orientation to complete waivers, pack gear, get fitted for PFDs, etc.</li> <li>TRO will conduct orientation, provide river maps, and answer any questions about your trip.</li> <li>Load up gear in dry bags, and drive to Iron Gate boat landing for launch</li> <li>First night of camping will be at Gala campground</li> </ul> Total Day Paddle Length/Time: 11 miles / 5-6 hours
DAY 2	<ul> <li>Paddle from Gala campground to Horseshoe Bend campground</li> <li>Longest paddle day; TRO recommends starting Day 2 no later than 9am</li> <li>Day 2 includes: <ul> <li>Paddle a the most remote section of the Upper James River Water trail with a 11 mile stretch with only a single house visible.</li> <li>Numerous river cliffs and seven sets of islands along your paddle</li> </ul> </li> <li>Total Day Paddle Length/Time: 18 miles / 7-8 hours</li> </ul>
DAY 3	<ul> <li>Paddle from Horseshoe Bend campground to Arcadia campground with stop in Buchanan/TRO 15 miles total paddle</li> <li>Paddle length of Horseshoe Bend Campgroup to Buchanan: 9 miles / 3 - 4 hours</li> <li>Resupply in Buchanan: water, ice, trash drop, access to your vehicles, restock food, charge phones, etc.</li> <li>Paddle length of Buchanan/TRO to Arcadia Campground: 6 miles, 2 ½ hours</li> <li>Total Day Paddle Length/Time: 15 miles / 5 - 6.5 hours</li> </ul>
DAY 4	<ul> <li>Paddle from Arcadia Campground to Wilderness Canoe (13 miles / 5 hours)</li> <li>Camp at Wilderness Canoe Campground (camping fee paid by TRO)</li> <li><u>3pm</u>: TRO staff will meet Troop at WCC to swap out canoes with kayaks</li> <li>TRO will shuttle drivers back to Buchanan so your troop can have their cars at WCC campground that evening. This will allow you to pack your cars with gear, eliminating the need to carry gear on Day 5. It also speeds up your departure time by about 2 hours on Day 5.</li> <li>Total Day Paddle Length/Time: 13 miles / 5 hours</li> </ul>
DAY 5	<ul> <li>8:30am: Pack camping gear into your vehicles and stage vehicles in parking areas</li> <li>Kayak the most exciting and scenic section of your entire trip!</li> <li>Launch by around 9am, for a <u>1 PM pickup at Snowden Take Out</u></li> <li>Drive back to Wilderness Canoe Campground &amp; depart for home</li> <li>Total Day Paddle Length/Time: 7 miles / 3 ½ to 4 hours (due to difficulty)</li> </ul>

# 5-Day/4-Night Packing List

#### **TWIN RIVER OUTFITTERS PROVIDES THE FOLLWING:**

- Trip orientation & safety briefing
- Detailed river maps
- All boats / PFDs / paddles & all shuttles
- 7 gallon water containers (1 gallon/per person/per day)
- Commercial grade dry bags and dry boxes

#### TROOPS SHOULD BRING THE FOLLOWING:

- Camping tent
- Sleeping bag, camp pillow, sleeping pads (most campsites are on gravel)
- Camp stove, pots, pans, plates, utensils, and dish cleaning gear
- Cooler for ice (not wider than 32")
- Food (4 breakfasts, 5 lunches, 4 dinners, & 4 river snacks)
- Clothes, toiletries, footwear 2 sets; river shoes and camp sandals
- Folding camping chair (Room in canoe for such comfort items)
- Fishing pole / tackle / license (optional)
- Throw rope, first aid kit
- Headlight / flashlights / lanterns
- Small folding shovel for digging cat holes
- Ample supply of sunscreen, bug spray, hats, & sunglasses for troop

#### **TRIP LEADER HELPFUL INFORMATION:**

- There is some down time each day, so plan accordingly (fishing, outdoor skills, games, white water merit badge, etc.)
- Cell phones: Verizon and Sprint seem to work the best, coverage available about 95% of trip. Bring your charger and charge your phone half way through the trip when you stop at Buchanan.
- Groups can resupply in Buchanan on day 3 so pack accordingly
- Firewood available to purchase
- Outfitter Liability waivers required for all participants. The waivers will be collected during check-in by the Outfitter. Please have these completed prior to arrival.
  - Form available online at <u>TwinRiverOutfitters.com</u>

# TROOPS ARE WELCOME TO CONTACT OUR RESERVATION OFFICE AT (540)-254-8012 OR SEND EMAILS TO TWINRIVEROUTFITTER@GMAIL.COM WITH ANY QUESTIONS.



# **RIVER CLEAN UP SERVICE PROJECT**

Twin River Outfitters is happy to assist any Scout Troop participating on a 50 miler trip to conduct a "RIVER CLEAN UP SERVICE PROJECT" as part of the 50 miler award qualification.

## <u>Conditions for "River Clean Up Service Project" per Scouting BSA:</u>

 "During the time on the trail or waterway, complete a minimum of 10 hours each of group work on projects to improve the trail, springs, campsite, portage or wilderness area. If after checking with recognized authorities, it is not possible to complete 10 hours each of group work on the trail, a similar project may be done in the unit's home area."

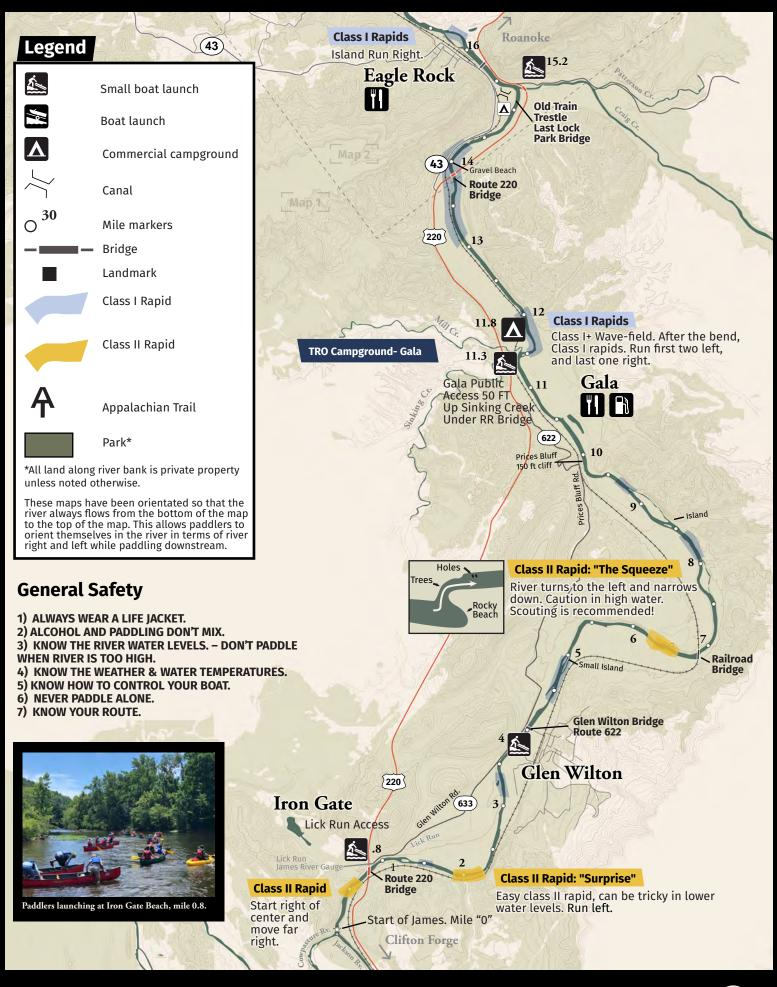
### To assist in the service project TRO will:

- Provide trash bags
- Pick up tires/garbage left at any boat landing or TRO campgrounds
  - $\circ$  If you leave trash at a location, please notify us so we can schedule a pick up.
    - Text: (540)-798-6564
    - Provide location and general description of garbage contents

### <u>Comments:</u>

- <u>Safety first!!!</u>
  - $\circ~$  Don't pick up any trash in a Class II rapid or near any unsafe water
  - Don't pick up anything sharp or rusty items
- Please ensure tires, bags, and/or debris are left clear of boat launch site.
  - $\circ$  Trash should be visible for pickup but out of the way.
- As a THANK YOU from Twin River Outfitters, each scout member can select one complementary T-Shirt OR Hat following completion of their trip.

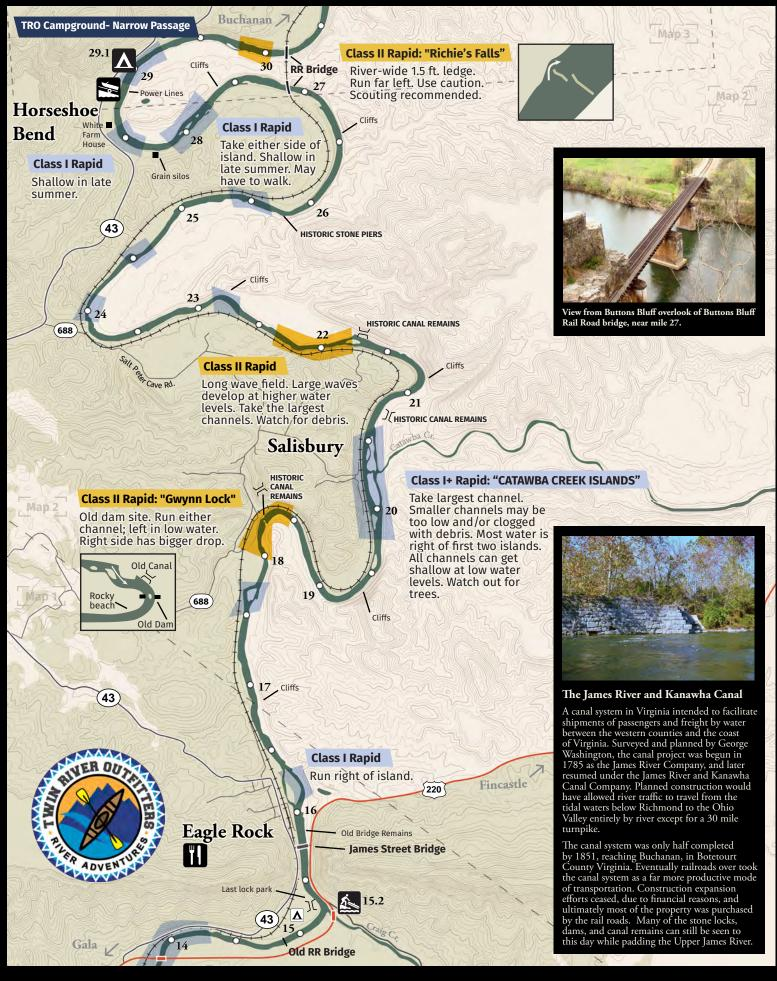




Map 1Iron Gate—Eagle RockMiles 0—16Twin River Outfitters640 Lowe Street Buchanan VAcanoevirginia.net540-254-8012

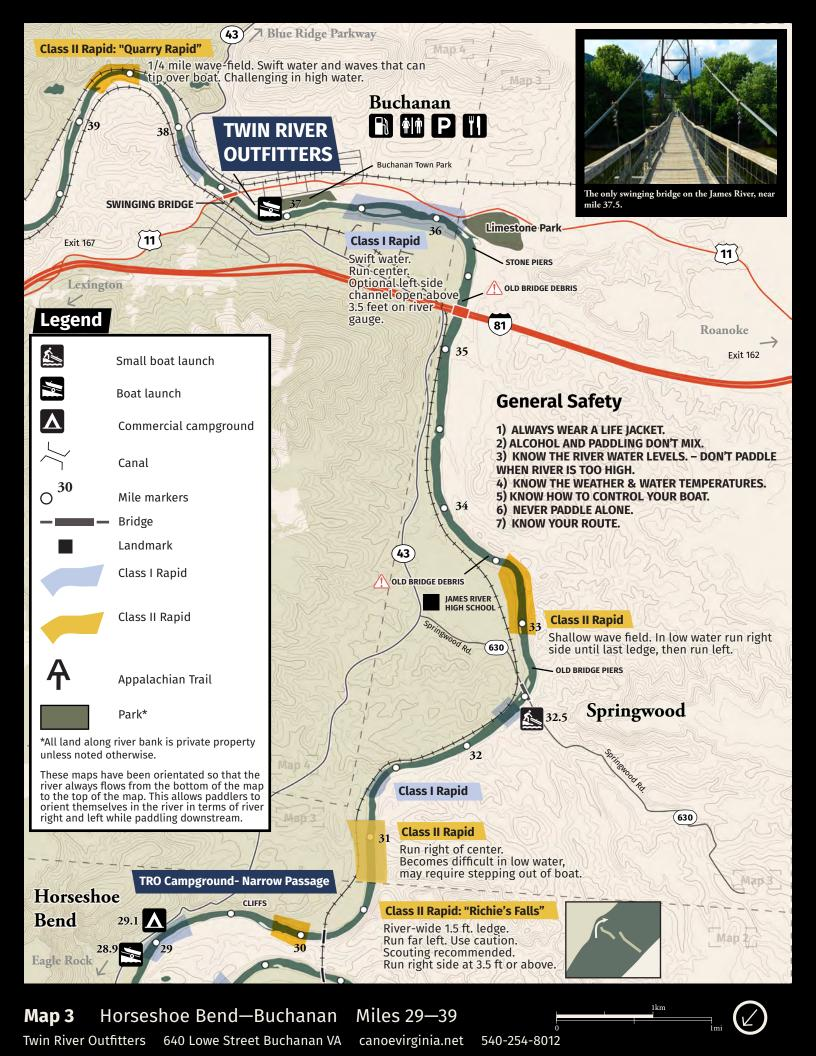
\_\_\_\_1km





Map 2Eagle Rock—Horseshoe BendMiles 14—30After hours and urgent issues call or text 540-261-7334 OR 540-798-6564

lkm

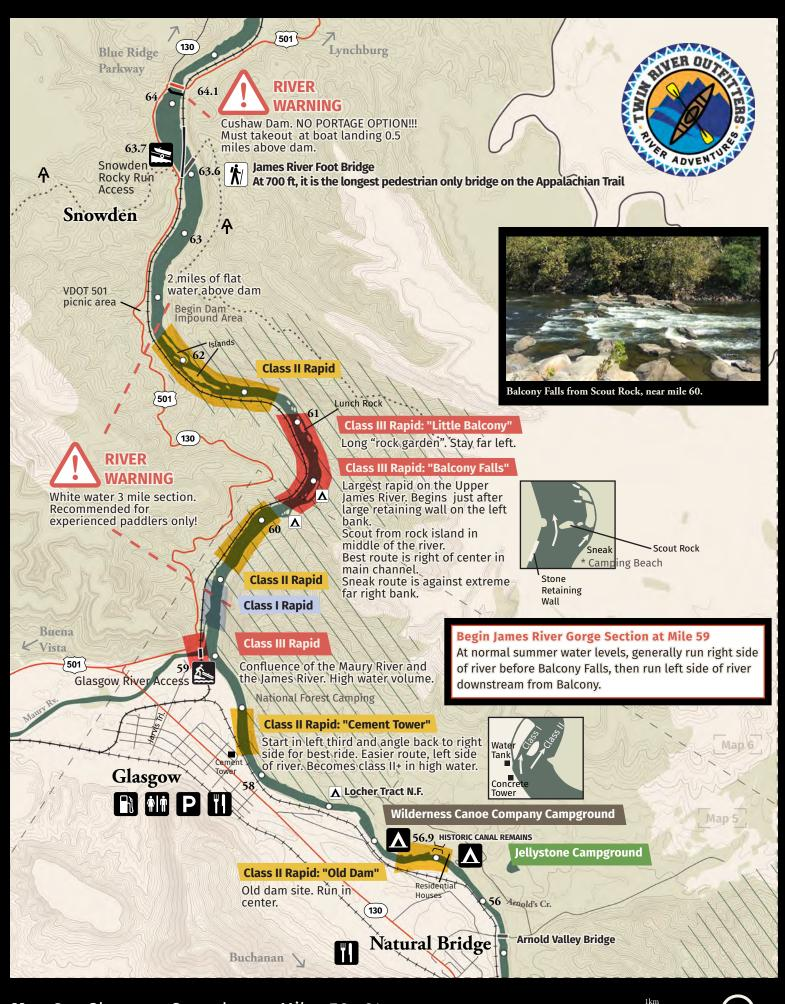




Map 4 Buchanan—Alpine Miles 36—48 After hours and urgent issues call or text 540-261-7334 OR 540-798-6564 K



Twin River Outfitters 640 Lowe Street Buchanan VA canoevirginia.net 540-254-8012



Map 6 Glasgow—Snowden Miles 56—64 After hours and urgent issues call or text 540-261-7334 OR 540-798-6564

K